


Census Demographic Data

"Current" Surveys

- American Housing Survey (AHS) -> HUD
- Housing Vacancy Survey (HVS) -> NYC
- Consumer Expenditure -> US Dept Labor
- Current Population Survey (CPS) -> US Dept Labor
- Nat'l Crime Vicitimization Survey (NCVS) -> US Dept Justice
- Nat'l Health Interview (HIS) -> CDC
- Survey of Income & Program Participation (SIPP) -> Census
- Nat'l Ambulatory Medical Cure Survey -> CDC
- Nat'l Hospital Ambulatory Medical Cure -> CDC
- American Community Survey (ACS) -> Census






DECENNIAL VS. ACS

Decennial Census

- A snapshot every 10 years
- Official count of the population
- Basic Characteristics.
- In tables "2010 Data" or "SF-2, -3, -4, etc."
- Block-level availability





The Census must also place to stay, so: If someone who has here on April 1, 20% she may be missed

1. How many people apartment, or mob

and other places, so: Do not count anyone liv

Obama





DECENNIAL VS. ACS



American Community Survey

- A moving picture: monthly
- Sample count based on population thresholds.
- "Deep" Characteristics:
 Social, Demographic,
 Economic, Housing
- In tables, refer to: "B-,
 C-, S-, and DP" id's
- Tract-level availability

ACS MERICAN * N Without health insurance MMUNITY The American Community Survey 질의 응답 ảo Sát Cộng

- Social Characteristics
 (DP02)
 - Educational Attainment
 - Marital Status
 - Fertility
 - Grandparents/Caregivers
 - Veterans
 - Disability
 - Place of Birth
 - Citizenship Status
 - Language
 - Ancestry/Tribal
 - School Enrolment
 - Degree



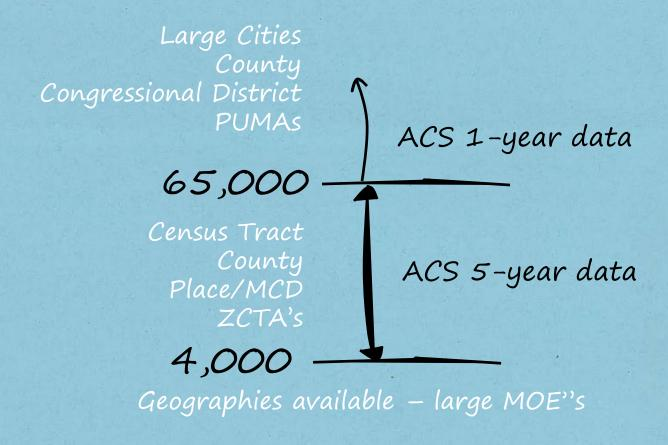
- Economic Characteristics (DP03)
 - Income & Earnings
 - Class of Worker
 - Employment Status
 - Occupation
 - Industry
 - Commute
 - Place of Work
 - Health Insurance
 - Food stamps/SNAP

Housing Characteristics (DP04)

- Tenure
- Occupancy & Structure
- Housing Value
- Taxes & Insurance
- Utilities
- Mortgage/Monthly Rent
- Year Structure Built
 - Year Householder moved
 - Vehicles
 - Monthly costs



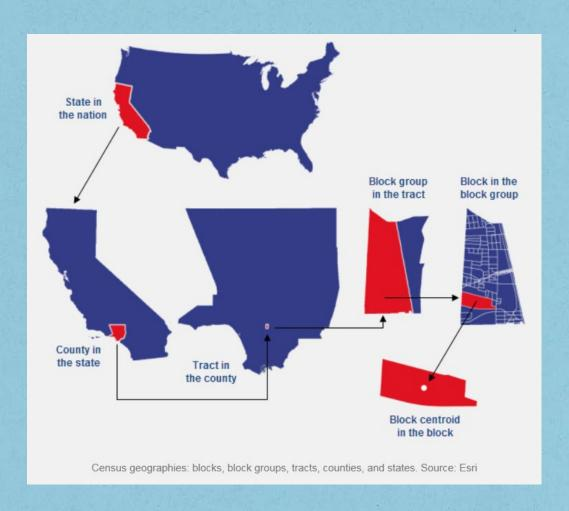
Thresholds for ACS data



Census Geographies in a Nutshell

Others:

- -ZCTA
- -Place
- -MCD
- -Congressional District



How to use Census Data

1. Geography (State, Co., ZIP or Tract)



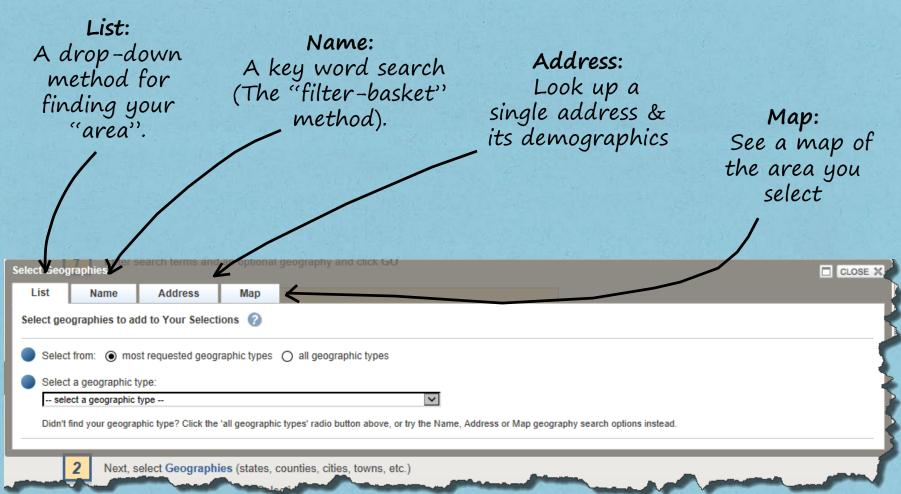
2. Subject (Demographic, Economic, etc.)



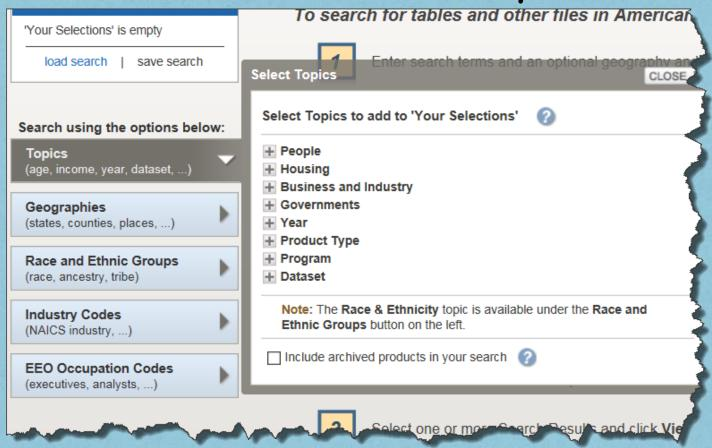
3. Time Frame (2000,2010, 2009-14 ACS)



-The 4 main "tabs":







You could also narrow down by using "topics"

David Kraiker

Data Dissemination Specialist

New York Regional Office-Census Bureau

david.j.kraiker@census.gov

Tel: 212-584-3440